LIVING IN THE LOWER HAWKESBURY FLOODPLAIN

DO YOU KNOW YOUR FLOOD RISK? ARE YOU PREPARED FOR FLOODS? FIND OUT MORE AT WWW.SES.NSW.GOV.AU

FLOODS. THE RISK IS REAL. FLOODS CAN BE

The Hawkesbury-Nepean Valley covers a wide area in Western Sydney from Bents Basin near Wallacia to the Brooklyn Bridge. The valley has a long history of dangerous and deep flooding. This is because floodwaters flow into the valley more quickly than they can flow out, causing them to back up. Heavy rain caused by an East Coast Low can lead to severe flooding in just a few days.

The March 2021 flood was only the 15th largest recorded flood in the region - though the impacts were felt far and wide. Floodwater severely impacted over 600 homes, over 30 caravan parks, hundreds of farms, and transport routes and essential services such as electricity were cut. The estimated damage bill was several hundred million dollars.

Floodwaters are also dangerous - they can be deeper and faster flowing than they seem, and full of hazardous materials such as toxic chemicals, sewage, broken building materials, sharp branches and wildlife (including snakes).

MUCH WORSE.

There have been much larger floods in the valley including the worst flood on record. In 1867, river levels reached 19.1 metres above normal river height at Windsor and the region was devastated. (See page 4 for flood comparisons.) If a similar flood happened now the consequences would be catastrophic - many lives would be at risk and almost 90,000 people would have to evacuate.

Floods are random, naturally occurring events. It's impossible to predict when the next major flood will happen. History has shown that serious floods can happen many times in a single decade, and not again for many years.



Many caravan parks were impacted by the March 2021 flood. Source: Adam Hollingworth



One of the chokepoints on the Hawkesbury River that cause floodwaters to back up the valley, March 2021 flood. Source: Adam Hollingworth





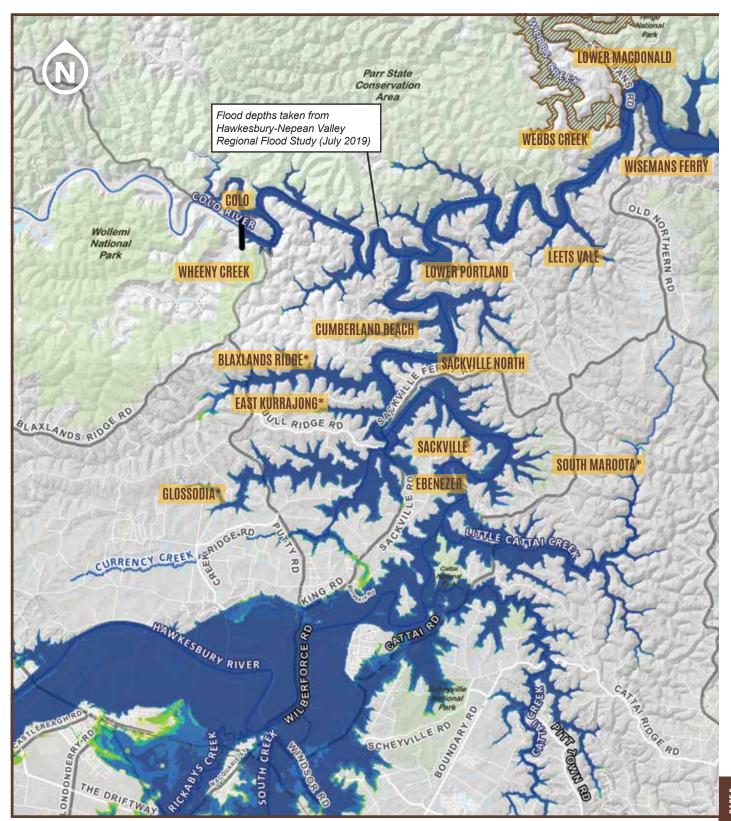


LOWER HAWKESBURY FLOODPLAIN.

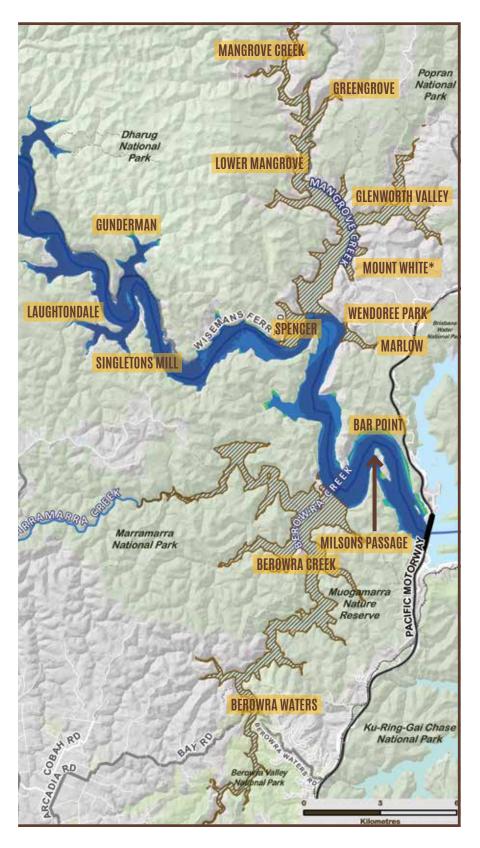


THE MAP BELOW HIGHLIGHTS SUBURBS AT GREATEST RISK OF FLOODING FROM THE LOWER HAWKESBURY RIVER. THE FIRST STEP TO BEING PREPARED FOR A FLOOD IS KNOWING YOUR FLOOD RISK.

THIS MAP SHOWS A FLOOD THAT HAS A 1 IN 500 OR A 0.2% CHANCE PER YEAR OF HAPPENING. THIS FLOOD HAS A 15% CHANCE OF HAPPENING IN AN 80-YEAR LIFETIME. IF YOUR SUBURB ISN'T LISTED, YOU COULD STILL BE AT RISK OF FLOODING.



PAGE 2



MAP KEY

DEPTH OF FLOODING



Flood extents only shown in this area.

1.2 - 2m 2 - 4m >4m

Limit of mapping

* Small proportion of properties flood in this suburb

Flood information source: Hawkesbury-Nepean Valley Regional Flood Study (WMAwater 2019, prepared for Infrastructure NSW).

The map shows flooding from the Hawkesbury-Nepean River system including backwater effects. It does not focus on local catchment or overland flooding - please contact your local council for this information.

YOUR LOCAL AREA: IN THE FLOOD ZONE.

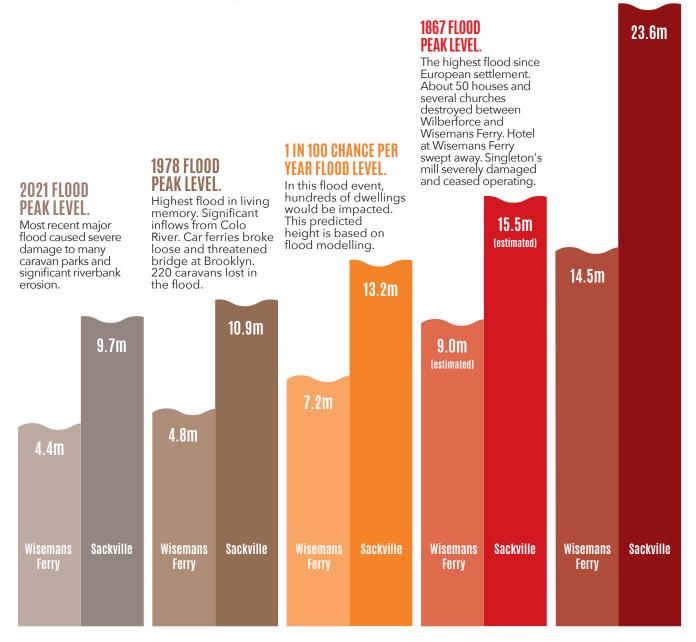
After Cattai Creek, the Hawkesbury River enters a series of steep gorges with narrow floodplains. These areas can flood quickly and deeply.

Roads in the Lower Hawkesbury are often close to the river. They are cut by relatively small floods, making evacuation difficult.

There are many caravan and recreational parks close to the river between Ebenezer and Brooklyn that need to be evacuated ahead of even relatively small floods.

PROBABLE MAXIMUM FLOOD LEVEL (PMF).

In this extremely rare event, extraordinarily deep and extensive floodwater would sweep down the valley with devastating effects. This predicted height is based on flood modelling.



These heights are relative to average sea level.

The information contained in this publication is based on knowledge and understanding at the time of compilation (August 2021). However, because of advances in knowledge, users are reminded of the need to ensure that information upon which they rely is up to date. NSW State Emergency Service takes no responsibility for the accuracy, currency, reliability and correctness of any information in the map (including, without limitation, any of the information provided by third parties) nor for the accuracy, currency, reliability and correctness of links or references to information sources with regard to the map. While all reasonable care has been taken in the compilation, to the extent permitted by law, NSW State Emergency Service and the State of New South Wales and its employees and agents exclude all liability for the accuracy or completeness of the information, or for any injury, loss, or damage whatsoever (including without limitation liability for negligence and consequential losses) suffered by any person acting, or purporting to act in reliance upon anything contained herein.

GET PREPARED IN THE LOWER HAWKESBURY FLOODPLAIN

THESE SIMPLE ACTIONS WILL HELP PREPARE YOUR HOUSEHOLD FOR FLOODS.
BEING PREPARED CAN SAVE LIVES.

How to prepare for flood



- Bureau of Meteorology: local weather updates: Visit www.bom.gov.au or download the BOM app
- NSW State Emergency Service (NSW SES): information on floods and storms
 Visit www.ses.nsw.gov.au and on social media including Facebook www.facebook.com/NSW.SES
- ABC Radio: the official emergency broadcaster Listen at reception.abc.net.au and ABC Listen app

✓ Prepare a Get Ready to Go kit

What to pack:

- Health care items like medications and prescriptions
- Copies of your important documents (hard copies or stored digitally)
- 3. Important valuables and momentos
- 4. Important phone numbers
- 5. Battery powered radio and torch
- 6. Clothing and personal items

✓ Make a plan for evacuation

Know where you will go, how you will get there, what evacuation routes you can use, what you will do with your animals, and how you will manage your health

Visit www.ses.nsw.gov.au/yourfloodplan for more information and tips. Find how to plan for your animals here - www.getreadyanimals.nsw.gov.au

✓ Share your plan

Talk with your relatives, friends, and neighbours about what you will do if you need to evacuate

What to do during a flood



Follow NSW SES Flood Advice and Emergency Warnings

- Listen to your local ABC radio station for up to date flood information and advice
- Follow advice from NSW SES if you are asked to evacuate, don't wait until it is too late



Take your emergency bag

 This should include your medications, prescriptions and any assistance equipment



Take your animals

• Put them on leads or in pet carriers



Know where to go

 Follow advice on evacuations and check live traffic information.
 Visit www.ses.nsw.gov.au and www.livetraffic.com or the Live Traffic app



Look out for each other

Share information with family, friends, and neighbours and help each other or those who may need assistance

Key contact information



www.ses.nsw.gov.au



138 737 for general enquiries



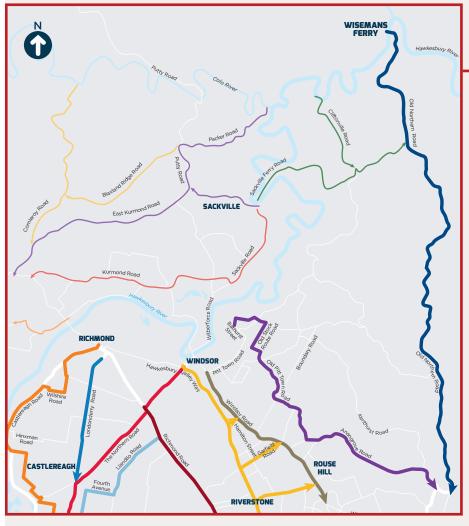
132 500 for emergency assistance during a flood



000 for life threatening emergencies

Your local evacuation routes

Your local flood evacuation routes include the Old Northern Road, and various local roads on the east and western side of the river as shown here.



Legend



Kurmond via Blaxland Ridge Road

Kurmond via East Kurrajong Road

Sackville & Kurmond Roads

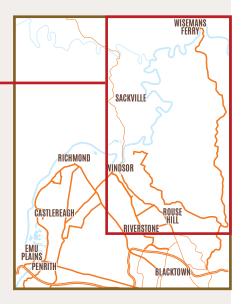
To Old Northern Road

North Richmond route

Need help?

For emergency help in floods call NSW SES on 132 500 In life threatening emergencies call Police/ Ambulance on 000

- Hearing/speech impaired SMS NRS: 0423 677 767
- Internet Relay: https://internet-relay.nrscall.gov.au
- If you are homeless call Link2Home on 1800 152 152



FLOOD FORECASTS AND DECISIONS ABOUT **EVACUATING**

The Bureau of Meteorology (BOM) predicts flood heights for the Hawkesbury-Nepean River at river height gauges located along the river.

Using these predictions, the NSW State Emergency Service (SES) makes decisions about the need to issue flood evacuation warnings and orders to keep communities safe.

During a flood you need to respond to evacuation advice. If you do not, you risk getting trapped and being unable to leave safely.

The main river height gauges in your floodplain are Hawkesbury River at Sackville, Lower Portland and Webbs Creek (Wisemans Ferry) and information is automatically updated on the BOM's website.







www.ses.nsw.gov.au/yourfloodplan